

India Meteorological Department (Ministry of Earth Sciences)

HOURLY UPDATE ON VERY SEVERE CYCLONIC STORM 'YAAS'

BULLETIN NO. 09

DATE: 26-05-2021 TIME OF ISSUE: 0530 HRS IST

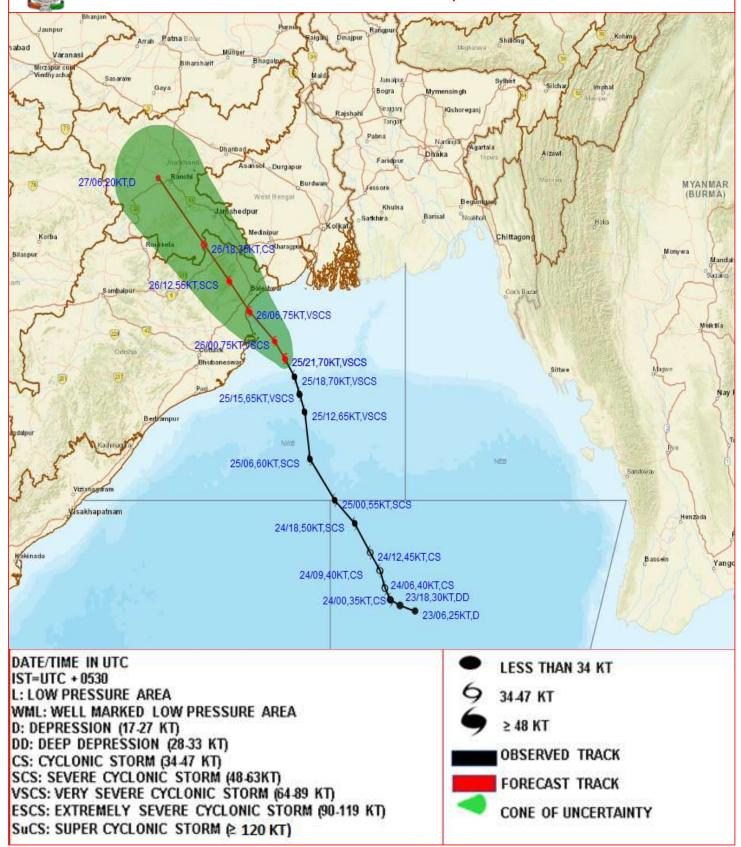
DATE/TIME (IST) OF	BASED ON 26-05-2021 (0430 HRS IST)
OBSERVATION	
LOCATION	THE VERY SEVERE CYCLONIC STORM 'YAAS' (PRONOUNCED
LATITUDE/LONGITUDE	AS 'YASS') LAY CENTRED AT 0430 HRS IST OF THE 26TH MAY,
	2021 OVER NORTHWEST BAY OF BENGAL NEAR LATITUDE
	20.7°N AND LONGITUDE 87.45°E, ABOUT 60 KM EAST OF
	DHAMRA., 90 KM EAST-NORTHEAST OF PARADIP, 100 KM
	SOUTH OF DIGHA. AND 105 KM SOUTH-SOUTHEAST OF
	BALASORE.
CURRENT INTENSITY	130-140 KMPH GUSTING TO 155 KMPH
NEAR CENTRE	
PAST MOVEMENT	MOVED NORTH-NORTHWESTWARDS WITH A SPEED OF ABOUT
	15 KMPH DURING PAST 06 HOURS.
FORECAST MOVEMENT	IT IS LIKELY TO MOVE NORTH-NORTHWESTWARDS, AND
AND INTENSITY	REACH NEAR NORTH ODISHA COAST CLOSE TO DHAMRA
	PORT BY THE EARLY MORNING OF WEDNESDAY, THE 26TH
	MAY. IT IS VERY LIKELY TO CROSS NORTH ODISHA-WEST
	BENGAL COASTS BETWEEN PARADIP AND SAGAR ISLANDS
	CLOSE TO NORTH OF DHAMRA AND SOUTH OF BALASORE,
	DURING NOON OF WEDNESDAY, THE 26TH MAY AS A VERY
	SEVERE CYCLONIC STORM WITH WIND SPEED OF 130-140
	KMPH GUSTING TO 155 KMPH.
	ODISHA: LIGHT TO MODERATE RAINFALL AT MOST PLACES
FORECAST RAINFALL	WITH HEAVY TO VERY HEAVY RAINS AT A FEW PLACES WITH
TOREO/IOT TO MINITALE	EXTREMELY HEAVY FALLS AT ISOLATED PLACES IN
	JAGATSINGHPUR, KENDRAPARA, JAJPUR, BHADRAK,
	BALASORE, MAYURBHANJ, CUTTACK, DHENKANAL,
	KEONJHARGARH AND HEAVY FALLS AT ISOLATED PLACES IN
	PURI, KHURDA, ANGUL, DEOGARH, SUNDERGARH ON 26 TH
	MAY.
	WEST BENGAL: LIGHT TO MODERATE RAINFALL AT MOST
	PLACES WITH EXTREMELY HEAVY RAINFALL AT ISOLATED
	PLACES OVER MEDINIPUR AND HEAVY TO VERY HEAVY
	RAINFALL AT ISOLATED PLACES OVER JHARGRAM, BANKURA, SOUTH 24 PARGANAS AND HEAVY FALLS AT ISOLATED
	PLACES OVER PURULIA, NADIA, MURSHIDABAD, EAST
	BARDHAMAN, HOWRAH, HOOGHLY, KOLKATA, NORTH 24
	PARGANAS, HALDIA, DARJEELING, KALIMPONG DISTRICTS ON

	26 TH MAY JHARKHAND: LIGHT TO MODERATE RAINFALL AT MOST PLACES WITH HEAVY TO VERY HEAVY RAINFALL AND EXTREMELY HEAVY FALLS AT ISOLATED PLACES ON 26 TH & 27 TH MAY.
FORECAST WIND SPEED (KMPH) DURING LANDFALL	130-140 KMPH GUSTTING TO 155 KMPH ALONG AND OFF KENDRAPARA, BHADRAK AND BALASORE DISTRICTS.
FORECAST STORM SURGE	TIDAL WAVES OF HEIGHT 2-4 METERS ABOVE ASTRONOMICAL TIDE ARE LIKELY TO INUNDATE LOW LYING AREAS OF BALASORE, BHADRAK AND ABOUT 2 METERS ABOVE ASTRONOMICAL TIDE ARE LIKELY TO INUNDATE LOW LYING AREAS OF MEDINIPUR, SOUTH 24 PARGANAS, KENDRAPARA & JAGATSINGHPUR DISTRICTS AROUND THE TIME OF LANDFALL.
REALISED WEATHER	WIND REPORTED AT 0430 HOURS IST OF 26.05.2021 IN KMPH: 80-90 KMPH GUSTING To 100 KMPH PREVAILS ALONG AND OFF NORTH ODISHA COAST. 70-80 KMPH GUSTING To 90 KMPH PREVAILS ALONG AND OFF ADJOINING WEST BENGAL COAST. ODISHA: - PARADIP- 41, BHUBANESHWAR-30, BALASORE-33, GOPALPUR-15, PURI-4 AND CHANDBALI-20. WEST BENGAL: - DIGHA- 45.
	RAINFALL IN CM (REPORTED DURING 0830 HOURS IST OF 25.05.2021 TO 0430 HOURS IST OF 26.05.2021): ODISHA:- BALASORE-3.0, CHANDABALI- 17.1, PARADIP-17.4, BHUBANESHWAR-3.0 AND PURI-1.9. WEST BENGAL: DIGHA-4.7, DIAMOND HARBOUR-1.3 AND HALDIA-1.1

Latest imagery from Doppler Weather RADAR Paradip



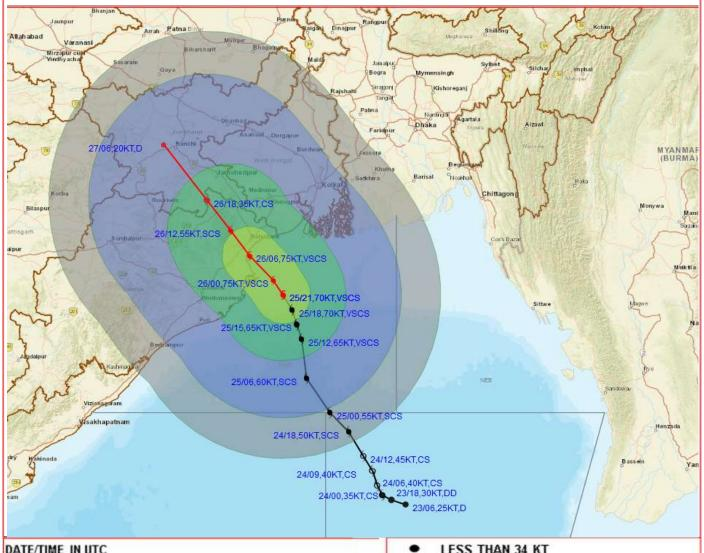
OBSERVED AND FORECAST TRACK ALONGWITH CONE OF UNCERTAINITY OF VERY SEVERE CYCLONIC STORM "YAAS" OVER NORTHWEST BAY OF BENGAL BASED ON 2100 UTC OF 25th MAY, 2021





OBSERVED AND FORECAST TRACK ALONGWITH QUADRANT WIND DISTRIBUTION OF VERY SEVERE CYCLONIC STORM "YAAS" OVER NORTHWEST BAY OF BENGAL BASED ON 2100 UTC OF 25th MAY,





DATE/TIME IN UTC IST=UTC + 0530 L: LOW PRESSURE AREA

WML: WELL MARKED LOW PRESSURE AREA

D: DEPRESSION (17-27 KT)
DD: DEEP DEPRESSION (28-33 KT)
CS: CYCLONIC STORM (34-47 KT)
SCS: SEVERE CYCLONIC STORM (48-63KT)

VSCS: VERY SEVERE CYCLONIC STORM (64.89 KT)
ESCS: EXTREMELY SEVERE CYCLONIC STORM (90.119 KT)

Sucs: SUPER CYCLONIC STORM € 120 KT)

LESS THAN 34 KT

9 34-47 KT

9 ≥ 48 KT

OBSERVED TRACK
FORECAST TRACK
CONE OF UNCERTAINTY

AREA OF MAXIMUM SUSTAINED WIND SPEED:

28-33 KT (52-61 KMPH)

34-49 KT (62-91 KMPH)

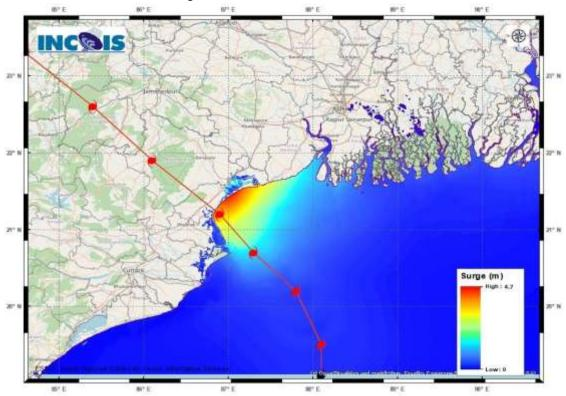
50-63 KT (92-117 KMPH)

≥ 64 KT (≥118 KMPH)

IMPACI	UVEK	IHE	SEA

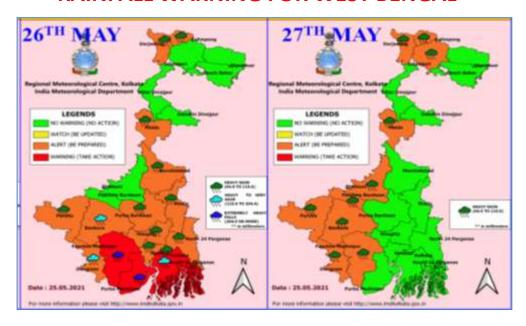
MSW (knot/kmph)	Impact	Action
28-33 (52-61)	Very rough seas	Total suspension of fishing operations
34-49 (62-91)	High to very high seas	Total suspension of fishing operations
50-63 (92-117)	Very high seas	Total suspension of fishing operations
≥ 64 (≥118)	Phenomenal	Total suspension of fishing operations

Storm Surge Forecast around the time of Landfall:

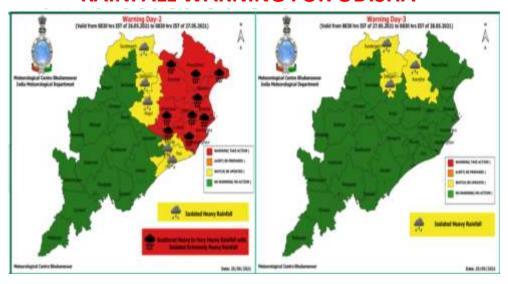


MANDAL/TALUK	DISTRICT	STATE / UNION TERRITO RY	NEAREST PLACEOF HABITATIO N	STORM SURGE (m)	EXPECTED INUNDATION EXTENT (km)
Baleshwar	Baleshwar	Odisha	Kumbhirgari	2.2-4.7	Upto 3.53
Bhadrak	Bhadrak	Odisha	Mohanpur	1.5-3.9	Upto 9.00
Jagatsinghpur	Jagatsinghapur	Odisha	Musadia	0.3-0.5	Upto 0.28
Kendraparha	Kendrapara	Odisha	Tikayat Nagar	0.2-1.7	Upto 5.47
Kanthi	Purba Medinipur	West Bengal	Safar Chata	0.5-2.9	Upto 1.50
Diamond Harbour	South 24 Parganas	West Bengal	Chakloknath	0.2-1.2	Upto 0.78
Basirhat	North 24 Parganas	West Bengal	Amlamethi	0.3-1.0	Upto 0.37
Tamluk	Purba Medinipur	West Bengal	Jamitta	0.3-1.3	Upto 0.42
Uluberiya	Haora	West Bengal	Denanchar OrphuliChar	0.3-0.5	Upto 0.42

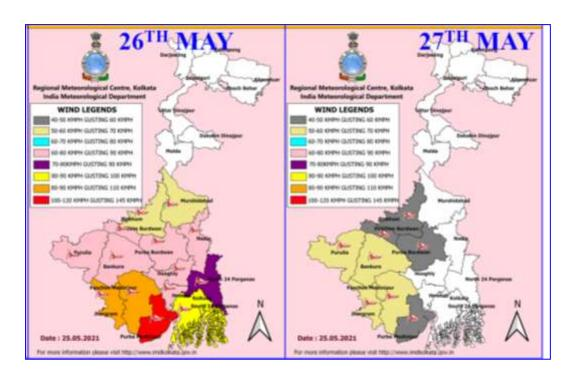
RAINFALL WARNING FOR WEST BENGAL



RAINFALL WARNING FOR ODISHA



WIND WARNING FOR WEST BENGAL



WIND WARNING FOR ODISHA

